### Active Transportation Alliance

Sustainable Transportation Forum



Maggie Melin Advocacy Manager



### **Our Mission**

To advocate for walking, bicycling, and public transit to create healthy, sustainable, equitable communities.

- Member-based not-for-profit organization
- Serves Chicagoland region
- Founded 1985 as Chicagoland Bicycle Federation
- 20,000+ members and supporters



### AGENDA

- Programs
  - Complete Streets (CS) Coalition
  - Bike Walk Every Town
  - Trail Connect Campaign
- Capital bill advocacy

### **Complete Streets Coalition**

Network of decision makers, government staff, and advocates gather to **advocate for complete streets** and sustainable, healthy, and equitable transportation in the Chicagoland region:

- professional development
- peer-learning
- knowledge sharing
- policy advocacy





CHICAGOLAND COMPLETE STREETS Coalition

## CS Coalition Vision Statement

"We envision a future where all Chicagoland communities offer

a safe, convenient, connected transportation environment

with abundant walking, bicycling and transit options available for all ages and abilities."



CHICAGOLAND COMPLETE STREETS Coalition

## CS Coalition Background

Began in 2015
5 co-chairs
Quarterly meetings
Monthly emails



Conlition

## CS Coalition Quarterly Meetings

- Winter 2018: Funding Walking & Biking Projects
- Spring 2019: Transportation & Equity
- Summer 2019: Bike & Scooter Share
- Fall 2019: Batavia Walking Tour (Oct. 11)

### Suburban Advocacy Program



Projects are easier to implement when there is strong **community support** and the right **policies/plans** are in place.





Chicagoland's voice for better biking, walking and transit.

### **Bike Walk Every Town**



### activetrans.org/bikewalkeverytown





## Bike Walk Every Town

- Trainings/workshops
- Campaign building
- Conference calls
- Google groups
- Webinars
- Mini-stipends
- Networking
- Resources





### Bike Walk Every Town - Resources

### Visit: <a>activetrans.org/bikewalkeverytown</a>

- Campaign building worksheets
- Campaign building tip sheets
- Case studies
- Letter and petition templates
- Policy & plan tracker
- Webinar links

Resources **Campaign Building Worksheets** Policy Assessment Worksheet (pdf) Policy Assessment FAQ (pdf) Sample Request Letter (doc, pdf) Campaign Action Planning Worksheet (pdf) Policy Platforms Bike Walk Every Town Local Policy Platform (pdf) Bike Walk Every Town State & Regional Policy Platform (pdf) Bike Walk Every Town Model Resolution (pdf) **Campaign Building Tip Sheets** Building a Base of Supporters (pdf) Outreach and Communications (pdf) Engaging Decisions Makers (pdf) How to Write a Petition (pdf) How to Develop an Elevator Pitch (pdf)

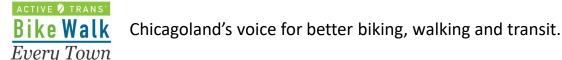


### Bike Walk Every Town - Webinars

- Election Advocacy Strategies
- Communication & Messaging
- Outreach Strategies & Petition Writing
- How-to of Organizing a Pop-up Event
- Bicycle Pedestrian Advisory Councils (BPAC) Panel Discussion
- Event Organizing Ideas and Tips
- Bikeway Design 101
- State Funding for Walking, Biking & Transit
- Trail Connect Campaign







### Bike Walk Every Town - Local Policy Platform

- Complete Streets Policy
- Active Transportation Plan
- Funding
- Implementation
- Advisory Council



Our goal is for every ruburban community in the Chicagoland region to adopt the following six platform items. By creating a more favorable policy environment with mechanisms in place for bilting and walking initiatives to thrive, individual projects to build or improve trails, bike lanes, sidewalk, intersections and transit access are much move likely to become a reality.

 Complete Streets Policy: Complete Streets are designed to support users of all modes of transportation. Passing a Complete Streets Policy can help ensure that all road users are considered in future transportation plans and projects. The policy should set a strong vision, establish performance metrics with measurable outcomes, and identify steps for implementation.

 Active Transportation Planu An Active Transportation Plan lays out a vision of a connected network of low-stress hikeways, trails, sidewalls and transit access to help prioritize infrastructure improvements and policies. Development of the plan should include a health and equity review, crash and safety analysis, community input and a framework for implementation. Mapping our improved options for biking, walking, and transit sets the stage for improving community safety, health, and equity.

Bike/Ped Funding and Budget Allocations Projects that have funding are the projects that usually
get priority. Funding, staff, and other resources in a community should be fairly allocated to biking and
walking projects. Communities may adopt a transportation badget that include line items for Complete
Streets and Active Transportation projects. Funding opportunities from federal, state, and regional levels
should be identified and sought after. Additional support for low and moderate resource communities
should be provided by regional, state, and federal governments.

 Bilze/Ped Implementation and Prioritization: The implementation of biking and walking improvements should be tracked through project prioritization and performance metrics. By developing a methodology and mapping out a plan for implementing infrastructure changes, a city or village can use these guidelines for upgrading the roadways to benefit people who bike and walk. Furthermore, an overvight entity can be established to ensure that projects are completed and reported-on.

 Bicycle and Pedestrian Advisory Committeer An Advisory Committee is made up of both resident advocates and public officials who are responsible for advising and holding the municipality accountable for bicycle and pedestrian projects and policies. The Committee should create an annual Complete Streets Report Card that includes metrics and an evaluation of the municipality's progress towards their plan and policy goals.

Vision Zeroi Vision Zero is an international traffic safety movement guided by the principle that no loss
of life on our streets is acceptable. Municipalities should commit to eliminating traffic fatalities as part
of existing plans and dedicate funding to implementing proven crash prevention measures on high-crash
corridors.





Chicagoland's voice for better biking, walking and transit.

**Bike Wa** Municipalities with a **Complete Streets Policy** North Chicago Comple Community without Policy Community with Policy, Complete Highland Community with Policy, In Progress Park Active 1 Algonaum alatine • Funding Wimette Estates Skokie Evanston Plaines Implem Bensenville Franklin Park Oak Park Advisor .ombard Forest Park Berwyn Brookfield Chicago Summit Willow Springs Lemont Riverdale Calumet Tinley Park 13.5 Richton Park, South Chicago 20-11 ACTIVE Date Created: 11/28/2016 TRANSPORTATION Fores Data Sources: NAVTEQ, CMAP, ALLIANCE Active Transportation Alliance.



14

### **Complete Streets Policies**

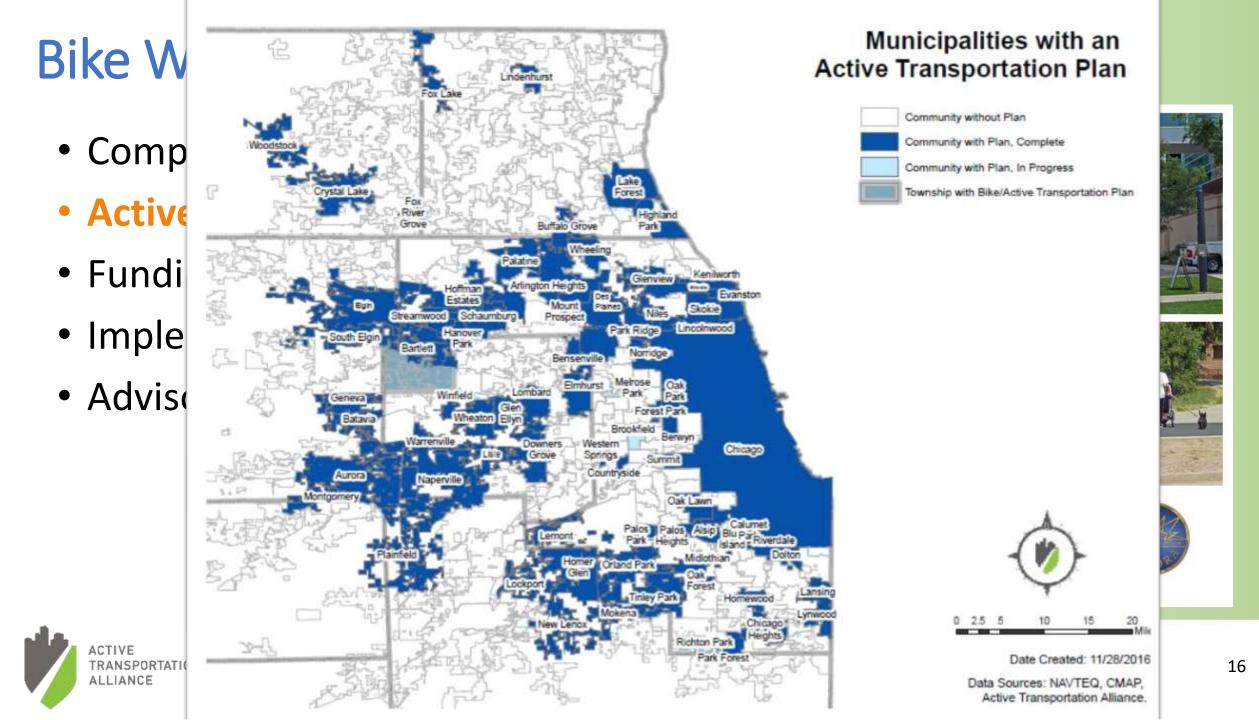
- Algonquin 2014
- Lakemoor 2014 (rated one of nation's top policies in 2015)

### **10 Elements of a Complete Streets Policy**

- 1. Vision and intent (includes equity)
- 2. Diverse users
- 3. Commitment in all projects and phases
- 4. Clear, accountable expectations
- 5. Jurisdiction/interagency coordination
- 6. Design & implementation timeframe
- 7. Land use and context sensitivity
- 8. Performance measures
- 9. Project selection criteria

10.Specific implementation steps





### **Active Transportation Plans**

- South Elgin 2014 bike/ped plan
- Fox Lake 2011 bike/ped plan
- Aurora 2008 bike/ped plan
- Elgin 2008 bike plan
- Batavia 2007 bike plan
- Geneva 2005 bike plan
- Montgomery bike plan in comprehensive plan





### Bike Walk Every Town - Local Policy Platform

- Complete Streets Policy
- Active Transportation Plan
- Funding
- Implementation
- Advisory Council







### **Federal Funding - ITEP**

Location	Cycle Date	Project Title	Fe	deral Funds
Algonquin	2013 Cycle	Harper Drive <b>Multi-Use Path</b>	\$	677,520
		Kautz Road <b>Multi-Use Path</b>		
Aurora	2013 Cycle	Extension 2013	\$	438,720
Lakemoor	2013 Cycle	Wegner-Darrell <b>Ped/Bike Path</b>	\$	264,400
City of McHenry	2013 Cycle	Municipal <b>Bike Path</b>	\$	358,840
City of McHenry	2013 Cycle	Miller Road <b>Bike Path</b>	\$	354,000
		Algonquin Main Street Protected		
Algonquin	2018 Cycle	Bike Lane	\$	1,196,800
Aurora	2018 Cycle	Prairie Path - Aurora	\$	610,470
Cary	2018 Cycle	Hoffman Park <b>Bike Path</b>	\$	1,104,000

19

### Federal Funding – CMAP/TAP & SRTS

	<b>CMAQ TAP</b>				
Location	Cycle Date	Project Title	F	ederal Funds	Г
Algonquin		Longmeadow Parkway <b>Bike Path</b>			L
County	Cycle 2016-20	Extensions	\$	1,400,023	
Aurora	Cycle 2016-20	Edgelawn Dr <b>Bikeway</b> Project	\$	322,440	
					L
Aurora	Cycle 2016-20	Montgomery Rd Multi-Use Path	\$	430,068	
		IL 38/E State St from IL 25/Bennett			
Geneva	Cycle 2016-20	St to Kirk Rd <b>Bicycle Facilities</b>	\$	452,550	L
	,			,	
Kane County	Cycle 2018-22	Metra Bike Parking Expansion	\$	306,000	
,	,			,	
Aurora	Cycle 2018-22	East New York Street <b>Bike Path</b>	\$	428,680	
		Great Western Regional Trail	1	-,	
		Extension (LeRoy Oakes Forest			
St. Charles	Cycle 2018-22	Preserve to Randall Rd)	\$	680,034	

#### 2019 Safe Routes to School Grant

- Village of Cary
- \$199,090
- Briargate Elementary
- Improvements: New
   Sidewalk, Sidewalk
   Gap Closure, Sidewalk
   Curb Ramp, Median
   Refuge/Center
   Crossing, Flashing
   Beacons, Crossing
   Improvements

## Bike Walk Every Town - Local Policy Platform

- Complete Streets Policy
- Active Transportation Plan
- Funding
- Implementation
- Advisory Council



- Batavia
- Elgin



Chicagoland's voice for better biking, walking and transit.

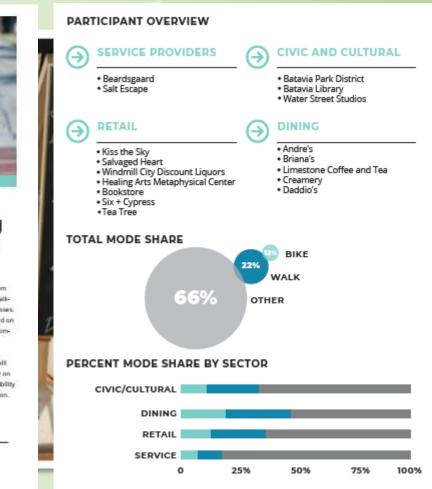
### Fox River Valley Campaign – Batavia

**Campaign:** Complete S chalk board project (W Bike Batavia)

- Customers marked how traveled on chalk boarc
- Organizing roundtable with businesses



Abby Beck and Sarah Greenhagen, Founders, WellBatavia Initiative





Chicagoland's voice for better biking, walking and transit.

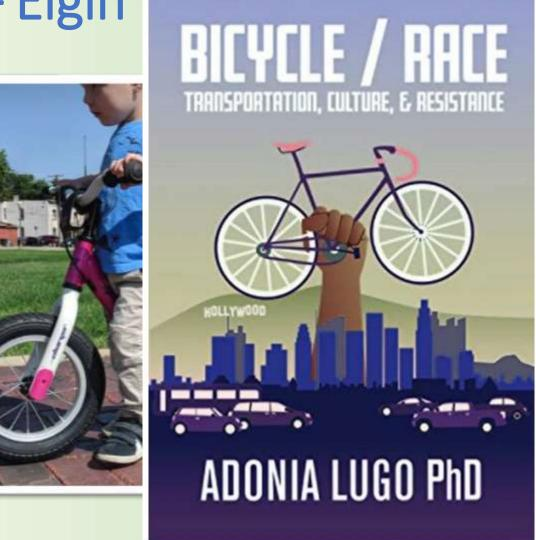
## Fox River Valley Campaign – Elgin

# **2018 Campaign:** Balance bike program for kids (Elgin Bike Hub)

- Workshops for low-income, Latino neighborhood
- Gathering residents' opinions to update ATP

# **2019 Campaign:** Film Screening & Book Discussion (Elgin Bike Hub)

- Community engagement
- Leadership development
- Equity discussions







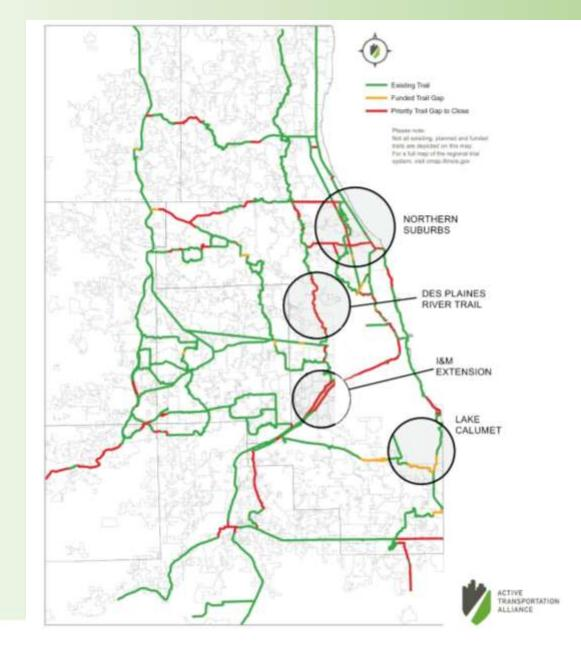


Chicagoland's voice for better biking, walking and transit.


## **Trail Connect Campaign**

Four Target Areas:

- The Lake Calumet region on Chicago's Far South Side
- The I&M Trail extension in Southwest Cook County
- The southern segment of the **Des Plaines River Trail** in Central Cook County
- East-west connections in the northern Cook County suburbs







### Capital Bill Advocacy Funding for walking, biking and trails



Chicagoland's voice for better biking, walking and transit.

### Capital bill to set aside **\$50 million annually** in state dollars for walking, biking, and trail projects.





- \$50 million annually (in addition to federal dollars) provided through Illinois Transportation Enhancement Program (ITEP), administered by IDOT.
- Prioritizes funds for high-need communities
  - Eliminates local match requirement for low-income communities
  - Sets aside at least 25% of funds for high-need communities.



### Why?

- High Demand:
  - Applications for ITEP funds have exceeded available dollars by a factor of 7.

vocacy	Status	Location	Funding Cycle	Proposed Project
volacy	Denied ITEP	McHenry	2013 Cycle	Riverwalk Lighting and Security
	Denied ITEP	, St. Charles	, 2013 Cycle	St. Charles - Great Western Trail East Extension
	Denied ITEP	Algonquin	2016 Cycle	Algonquin - Main Street Protected Bike Lane
	Denied ITEP	Aurora	2016 Cycle	Aurora Transportation Center Regional Facility Enhancements Project
	Denied ITEP	Batavia	2016 Cycle	Dick Young Lake Run Forest Preserve Trail Connection
	Denied ITEP	Batavia	2016 Cycle	Fabyan Pedestrian Bridge Fox River Trail
	Denied ITEP	Carpentersville	2016 Cycle	Brunner Raceway Forest Preserve Trail Connection
	Denied ITEP	Geneva	2016 Cycle	Kirk Road Multiuse Path
	Denied ITEP	Kane County	2016 Cycle	Randall Road Multiuse Path
	Denied ITEP	South Elgin	2016 Cycle	South Elgin Fox River Trail Gap
	Denied ITEP	St. Charles	2016 Cycle	Greatwestern Trail Extension
	Denied ITEP	West Dundee	2016 Cycle	Sleepy Hollow Road Trail
	Denied ITEP	Aurora	2018 Cycle	New York Street Bike Path Extension
	Denied ITEP	Batavia	2018 Cycle	Fox River Bike Path
	Denied ITEP	Elgin	2018 Cycle	Tyler Creek Greenway Trail Connection
	Denied ITEP	McHenry	2018 Cycle	Illinois Route 120 Pedestrian Lighting
	Denied ITEP	St. Charles	2018 Cycle	Indiana Street Bike/Pedestrian Bridge over Fox River
	Denied ITEP	Yorkville	2018 Cycle	Yorkville - ComEd Shared-Use Path
	Denied ITEP	Yorkville	2018 Cycle	Yorkville - Fox Road Shared-Use Path
	Denied ITEP	Sheridan	2018 Cycle	Sidewalk Network Improvement Project
	Denied CMAQ TAP	Algonquin	Cycle 2014-18	Longmeadow Road Bike Path Extensions
	Denied CMAQ TAP	Algonquin	Cycle 2016-20	Highland Ave Multi-use Trail from Tanglewood Dr to Haegers Bend Rd
	Denied CMAQ TAP	South Elgin	Cycle 2016-20	Fox River Trail UPRR Underpass
	Denied CMAQ TAP	Algonquin	Cycle 2018-22	Bike path along Randall Road
nd's voice for b	<sup>)e</sup> Denied CMAQ TAP	Algonquin	Cycle 2018-22	Multi-Use path along Main St, Park St, Harrison St and Riverview Dr
	Denied CMAQ TAP	Aurora	Cycle 2018-22	Bike Share Program Expansion for City of Aurora



### How?

- Developed relationships with state legislators – found champions.
- Local Advocacy:

Supporters made 3,400+ connections via emails, tweets, calls.

### Elgin legislators support funding trails and safe streets

Apr 22, 2019 | by Barb Cornew



On a recent beautiful Friday afternoon along the Fox River Trail in Elgin, State Senator Cristina Castro and State Representative Anna Moeller said they will advocate for funding projects in a capital bill that will make the city safer and more friendly to people walking and biking.

This is good news for Active Trans and partners across the state who are calling for state legislators to dedicate \$50 million annually to safe streets and trails projects in a capital bill.

The Elgin event brought together various

supporters in the area. Including Elgin Bike Hub. Downtown Neighborhood Association of Elgin. members of Elgin City Council and longtime bicycling advocate Tom Armstrong.



- What's next?
  - IDOT to work out funding guidelines (funding cycle, how to apply, equity component, etc)
  - Guidelines to be approved by state senate and house



### Stay updated & thank you!

- Sign-up for our Complete Streets Coalition email list
  - Monthly newsletter includes latest funding opportunities
  - Join our October 11 walking tour of Batavia
- Become a Bike Walk Every Town advocate for your community
- Email Maggie@activetrans.org for more information

